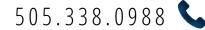
SANDIA HS AREA SAFETY AND TRAFFIC CALMING STUDY



COUNCIL DISTRICT 7 PROJECT COUNCILOR TAMMY FIEBELKORN






CONTACT INFORMATION



Stephen Montaño smontano@lee-eng.com

INTRODUCTION



SCHEDULE

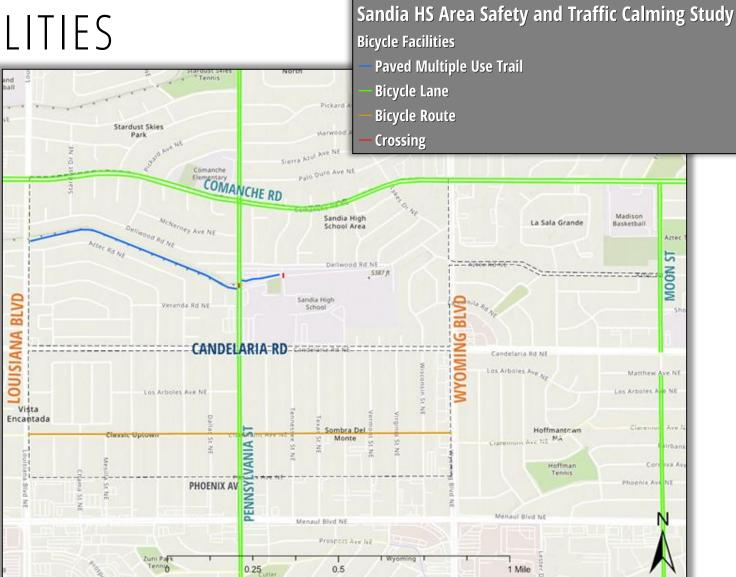
Data Collection and Preliminary Analysis	March 2023
Initial Site Visit and Walking Workshop	March 14 th , 2023
Traffic and Safety Analysis	March 15 th – April 14 th , 2023
Public Meeting #1 – Initial Findings	April 20 th , 2023
Safety Mitigation Strategies	April 21 st – May 19 th , 2023
Public Meeting #2 - Findings & Recommendations	Week of May 22 nd , 2023
Final Report	July 2023

Sandia HS Area Safety and Traffic Calming Study Study Area **Road Functional Class** Collectors Loma Del Rey **Local Streets** Comanche Elementary. Sandia High School Area La Sala Grande MOON 5387 ft BLVD Sandia High School LOUISIANA CANDELARIA RD Los Arboles Ave NE VANIA ST Sombra Del Cordova A PENNSY AN XINBOHA Menaul Blvd NE Prospect Ave NE 0.25 0.5 1 Mile

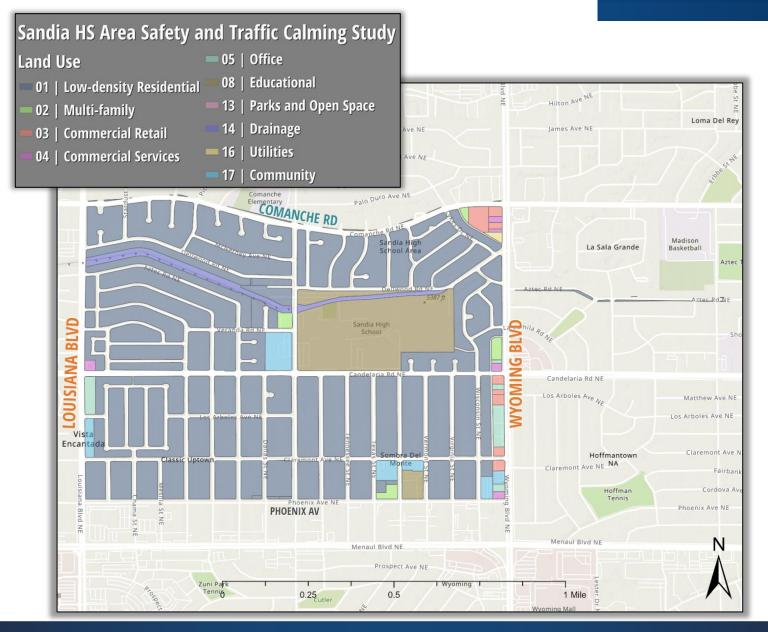
STUDY AREA



BICYCLE FACILITIES

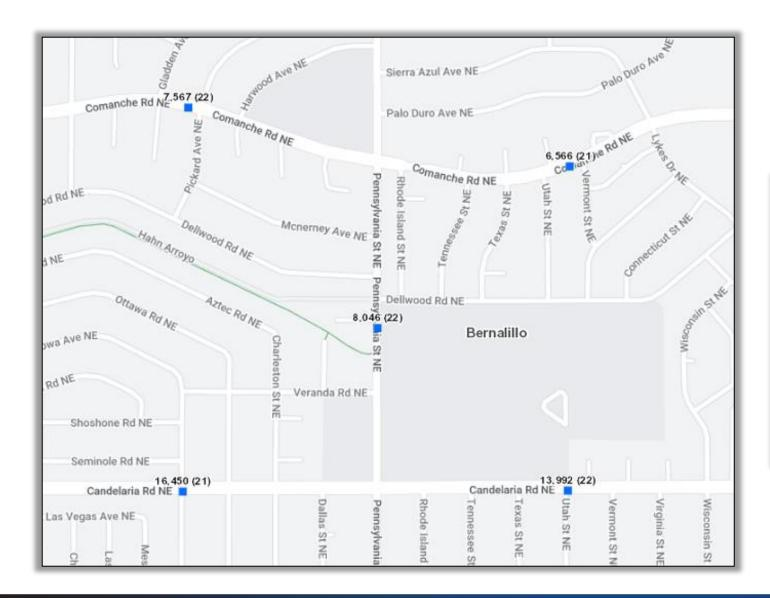




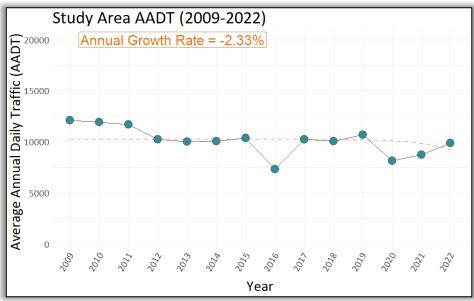


LAND USE

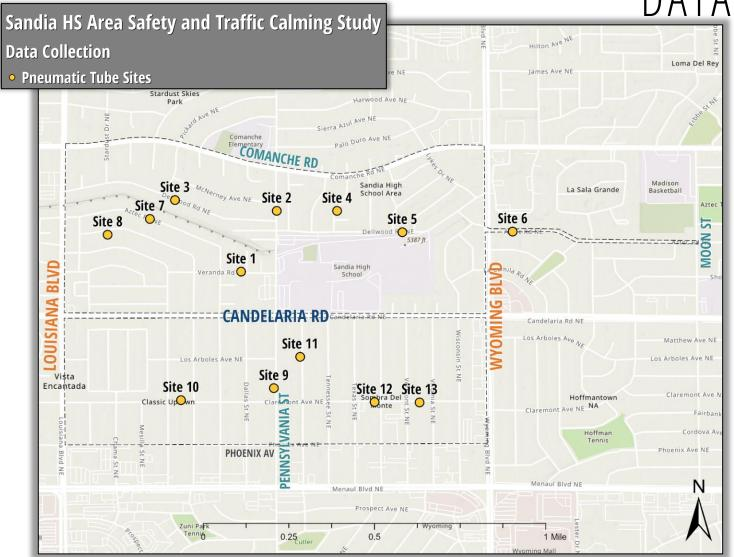




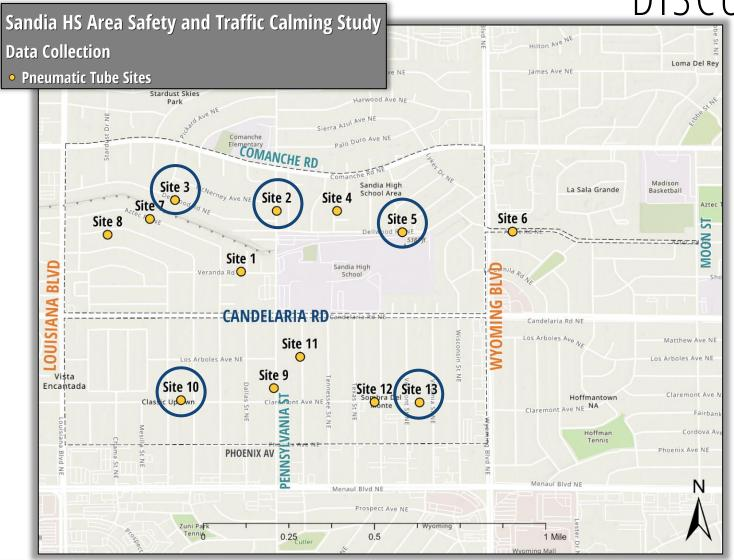
HISTORIC TRAFFIC VOLUMES



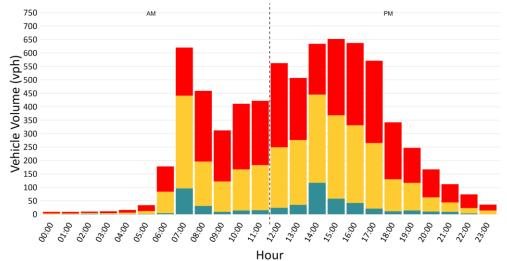
DATA COLLECTION

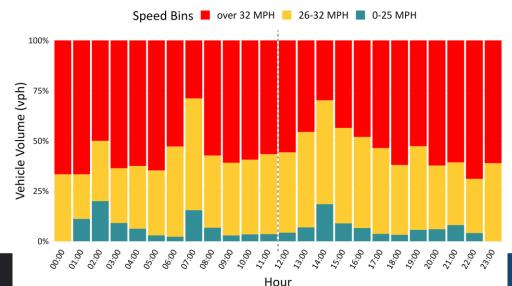


DISCUSSION SITES



Pennsylvania St - North of Dellwood Rd

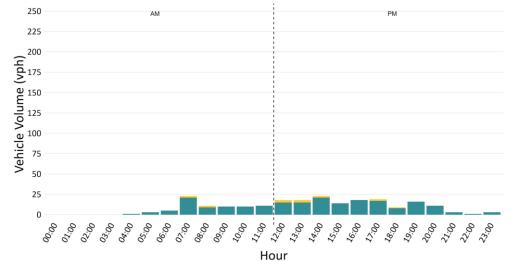


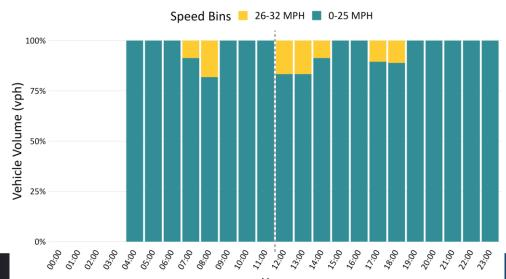


Speed Bins over 32 MPH 26-32 MPH 0-25 MPH

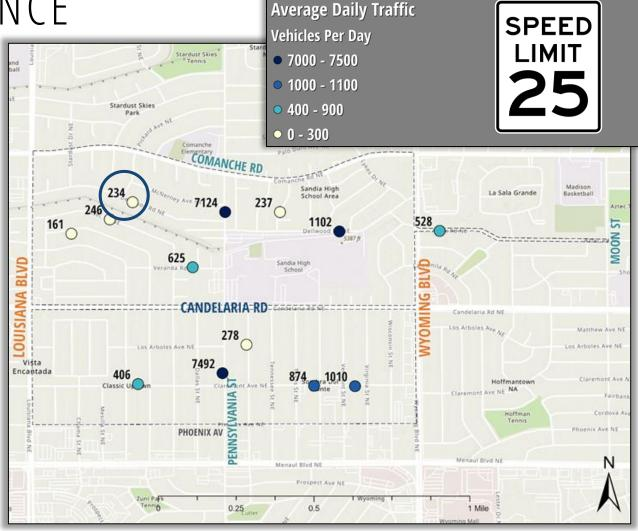


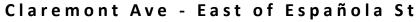


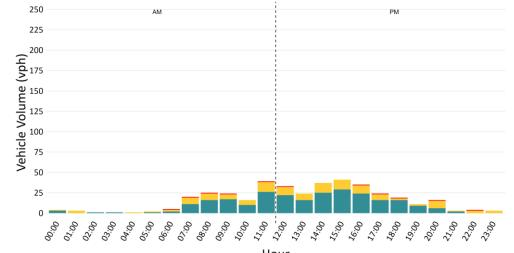


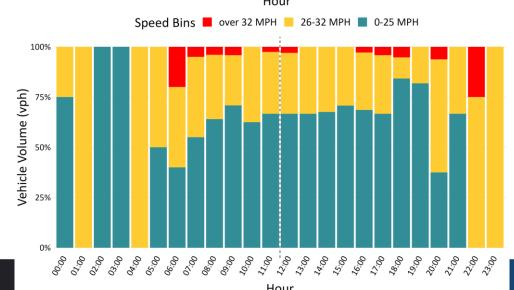


Speed Bins 26-32 MPH 0-25 MPH

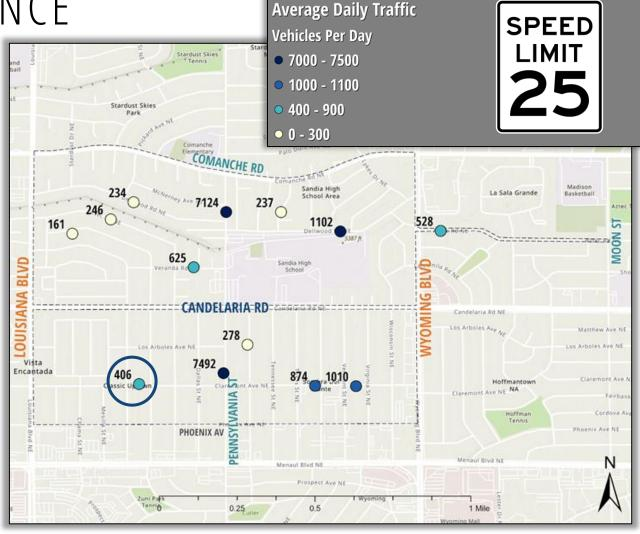




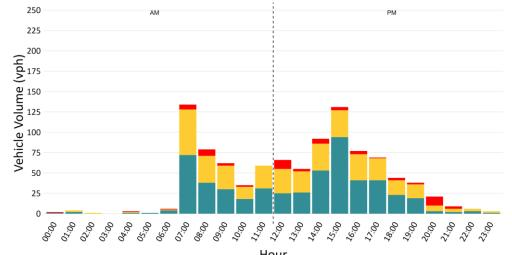


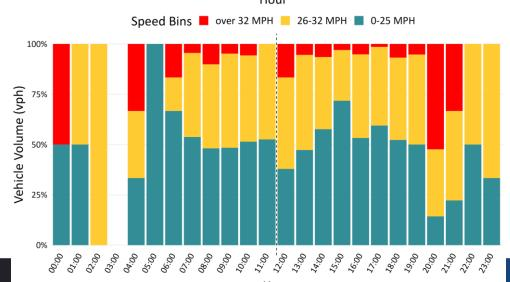


Speed Bins over 32 MPH 26-32 MPH 0-25 MPH

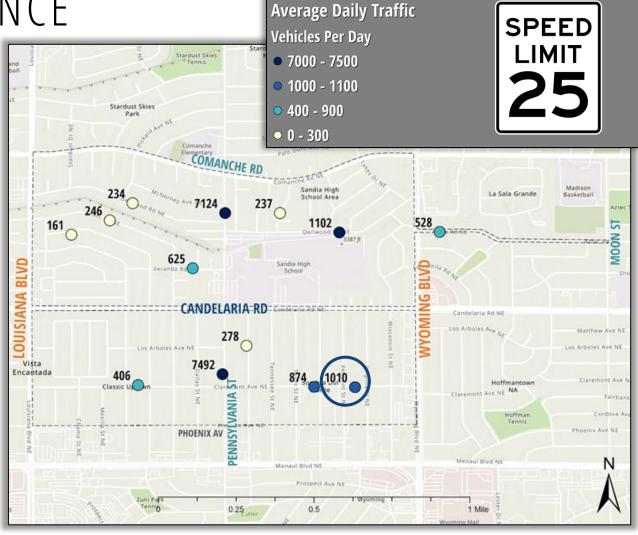


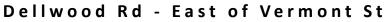


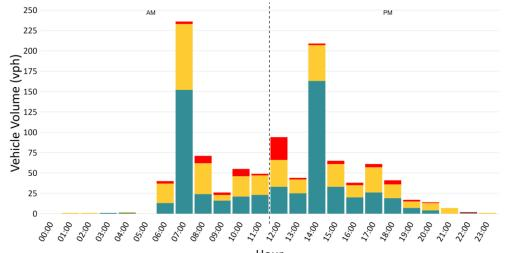


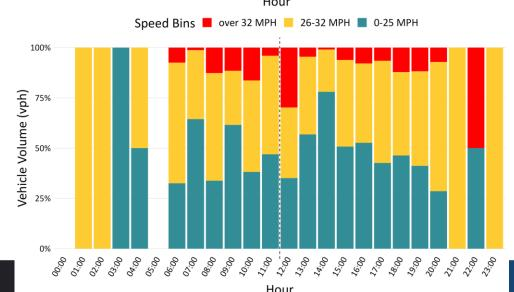


Speed Bins over 32 MPH 26-32 MPH 0-25 MPH

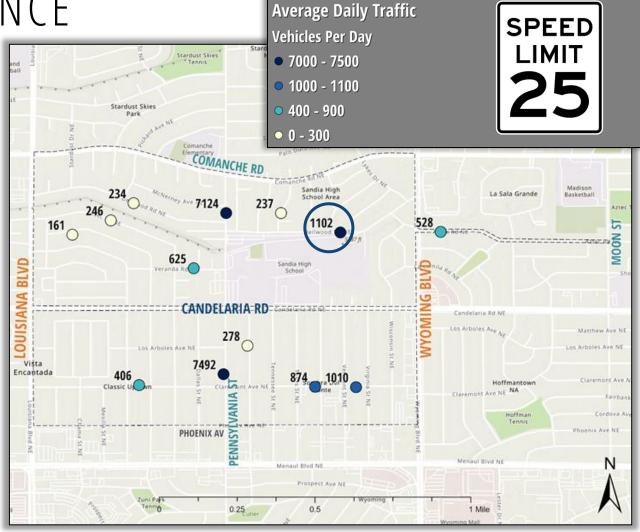


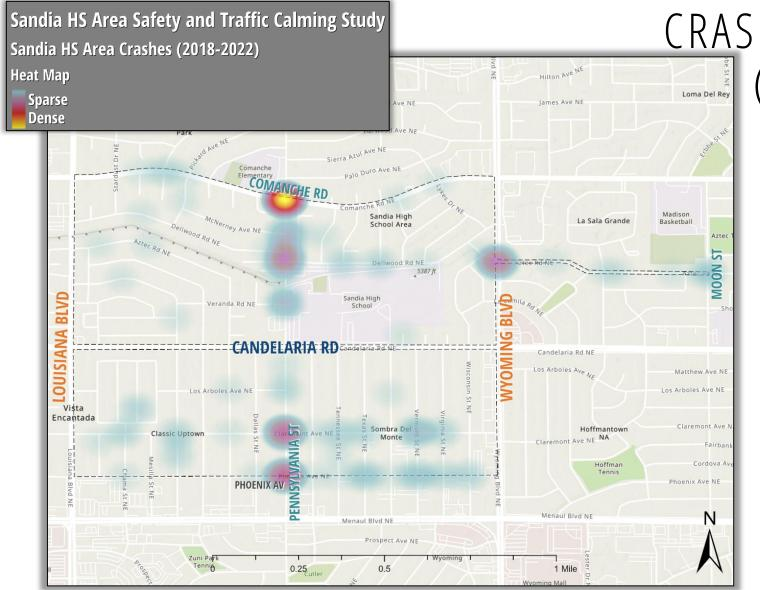






Speed Bins over 32 MPH 26-32 MPH 0-25 MPH

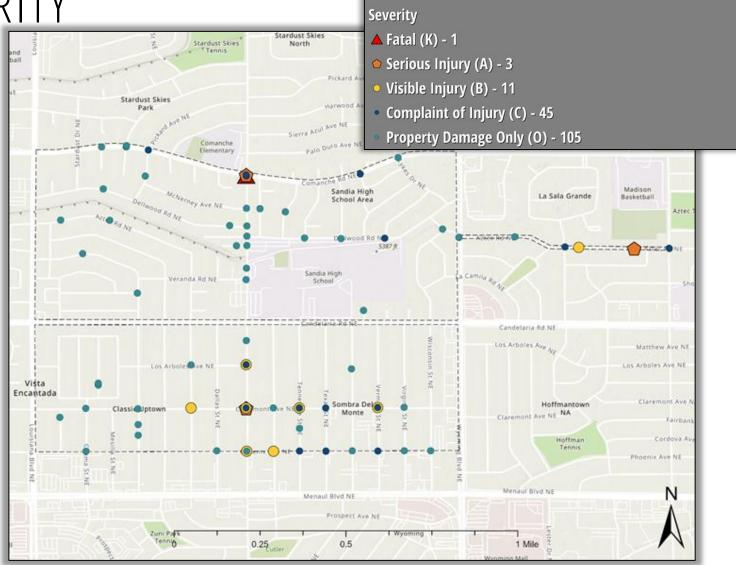






CRASH SEVERITY

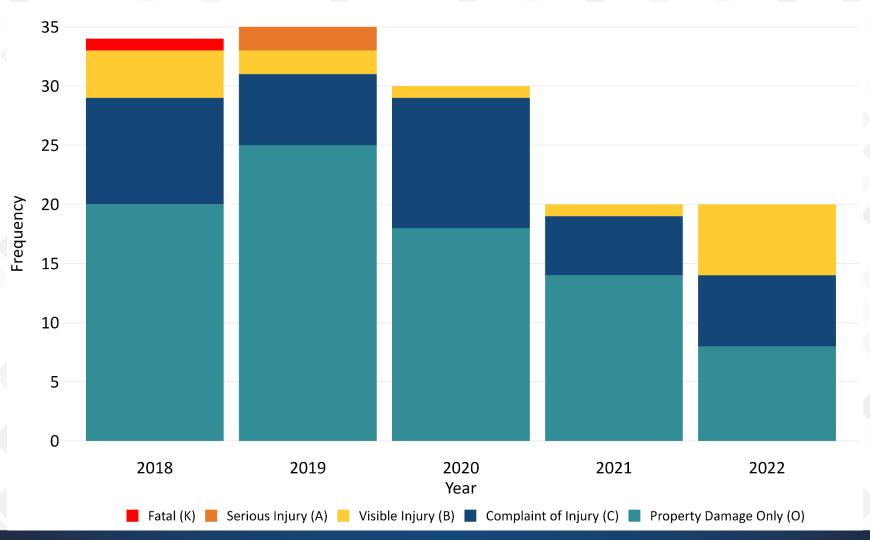
(2018-2022)



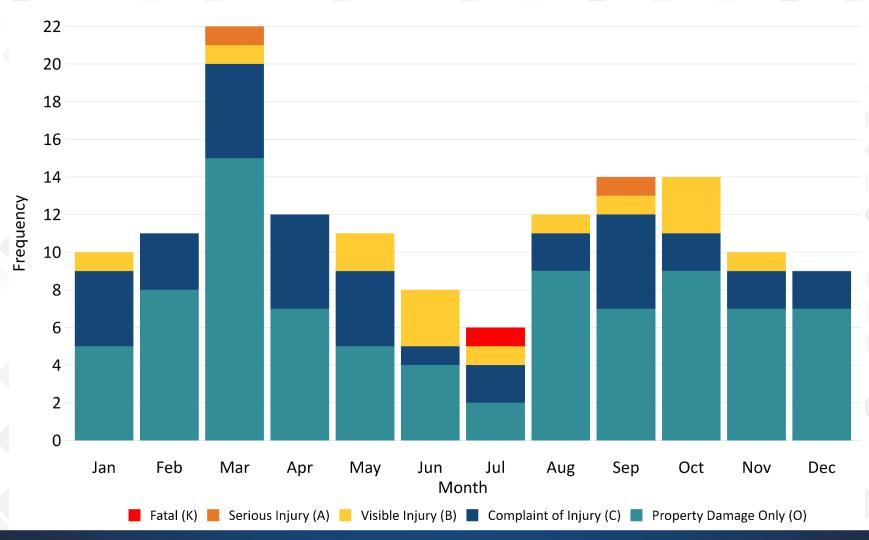
Sandia HS Area Safety and Traffic Calming Study

Sandia HS Area Crashes (2018-2022)

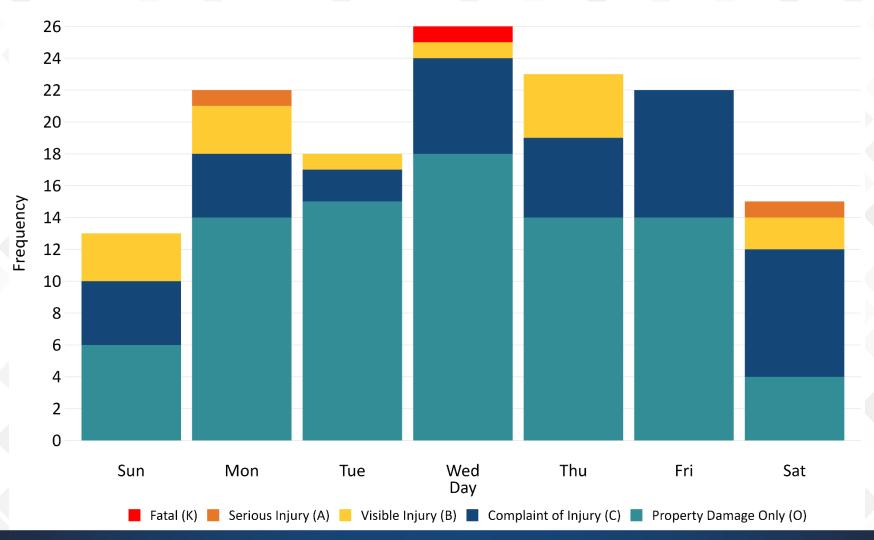
CRASH SEVERITY BY YEAR (2018-2022)



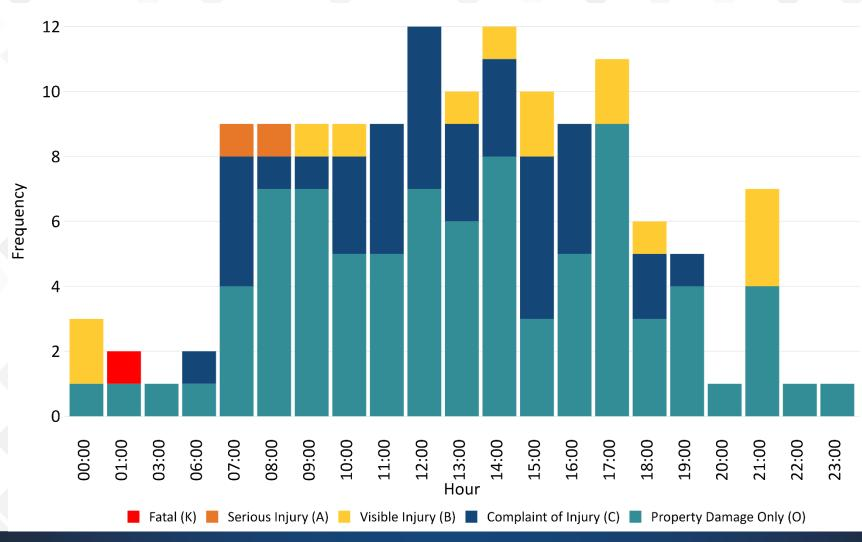
CRASH SEVERITY BY MONTH (2018-2022)



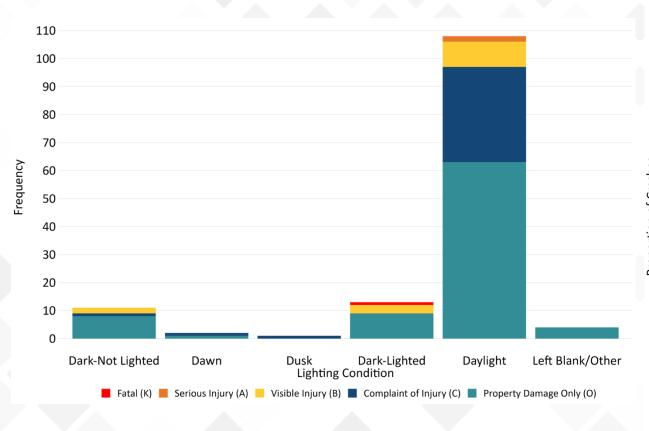
CRASH SEVERITY BY DAY (2018-2022)

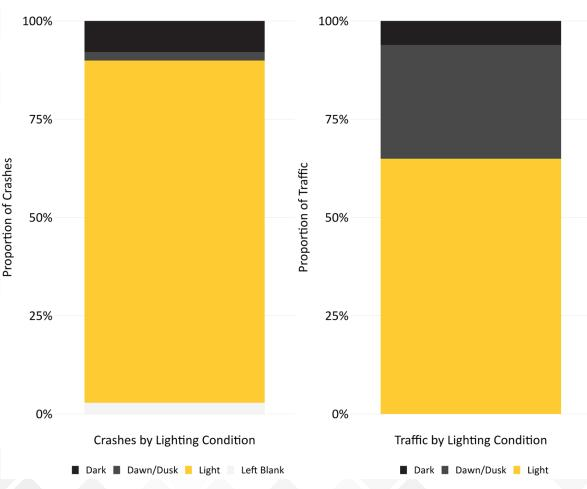


CRASH SEVERITY BY HOUR (2018-2022)



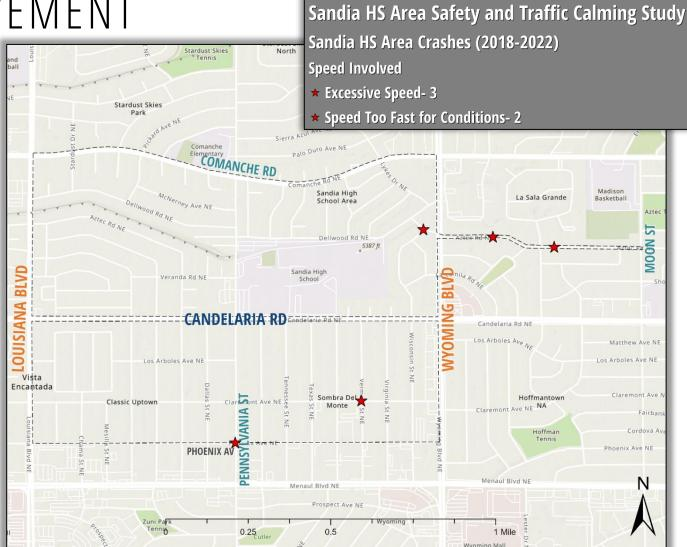
CRASH SEVERITY BY LIGHT (2018-2022)



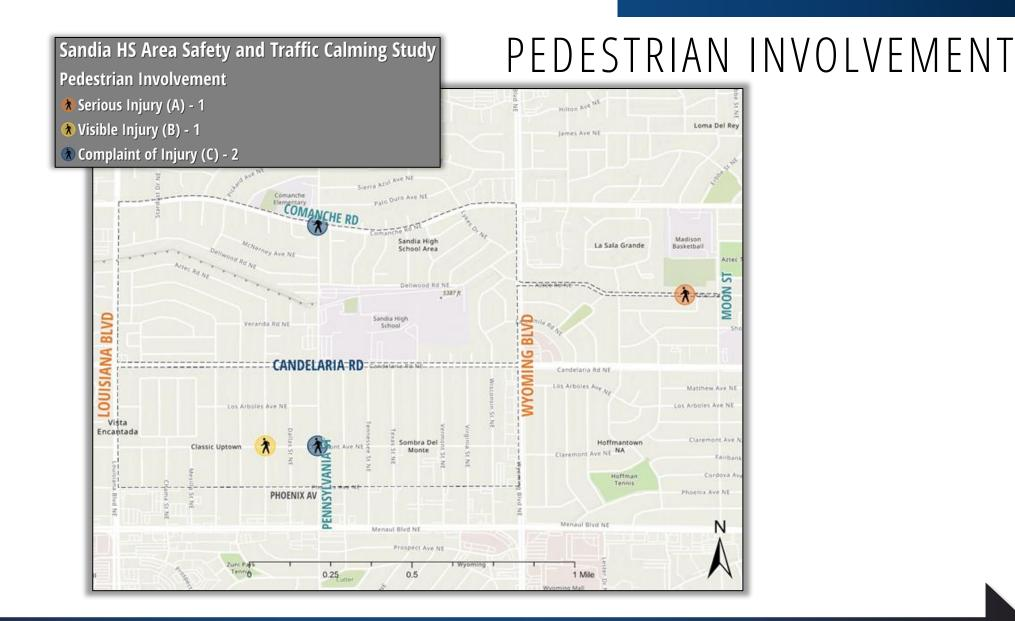




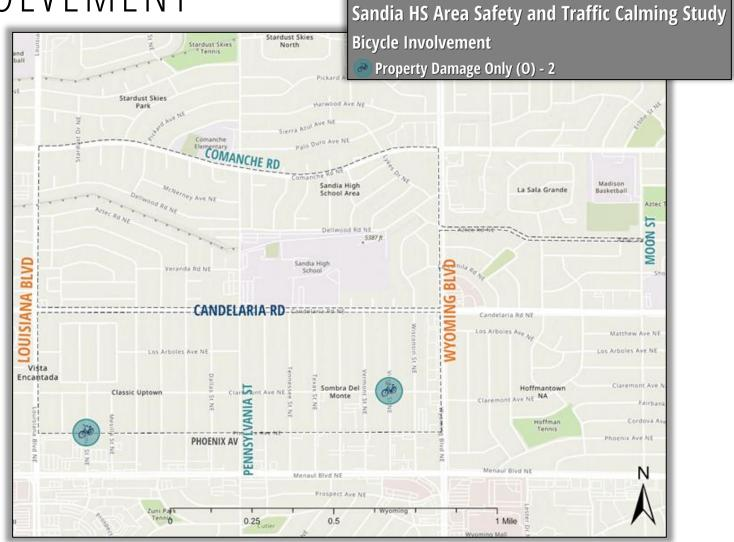
SPEED INVOLVEMENT



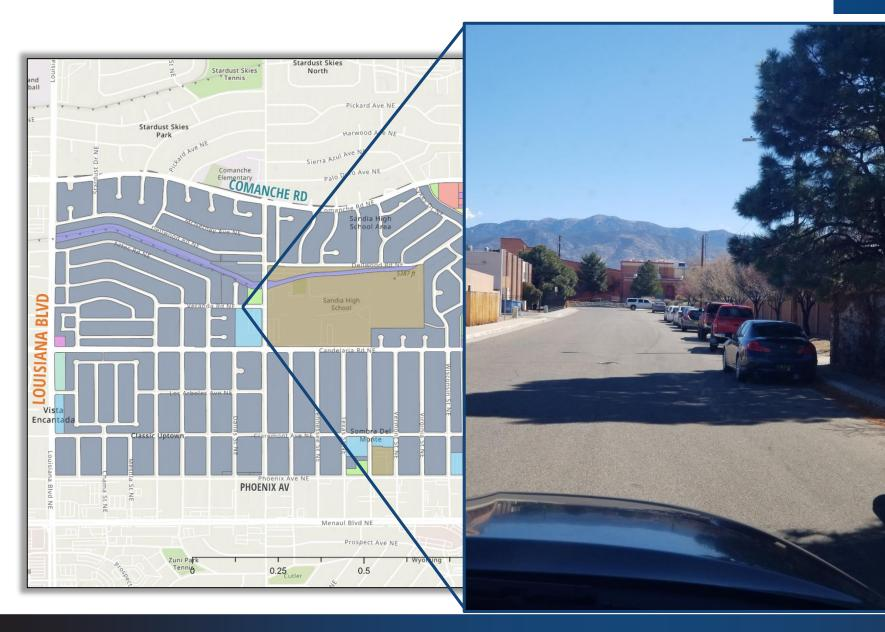




BICYCLE INVOLVEMENT

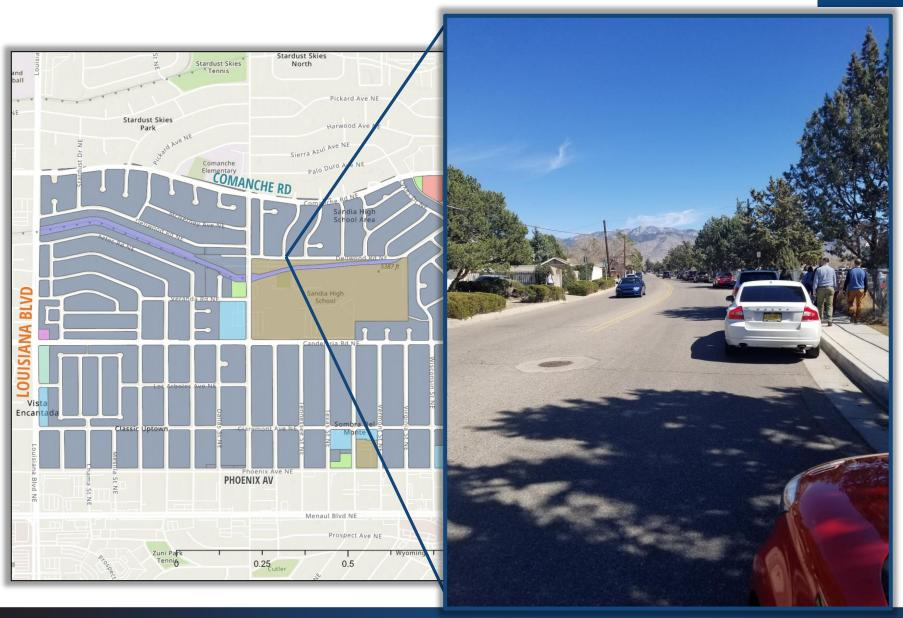






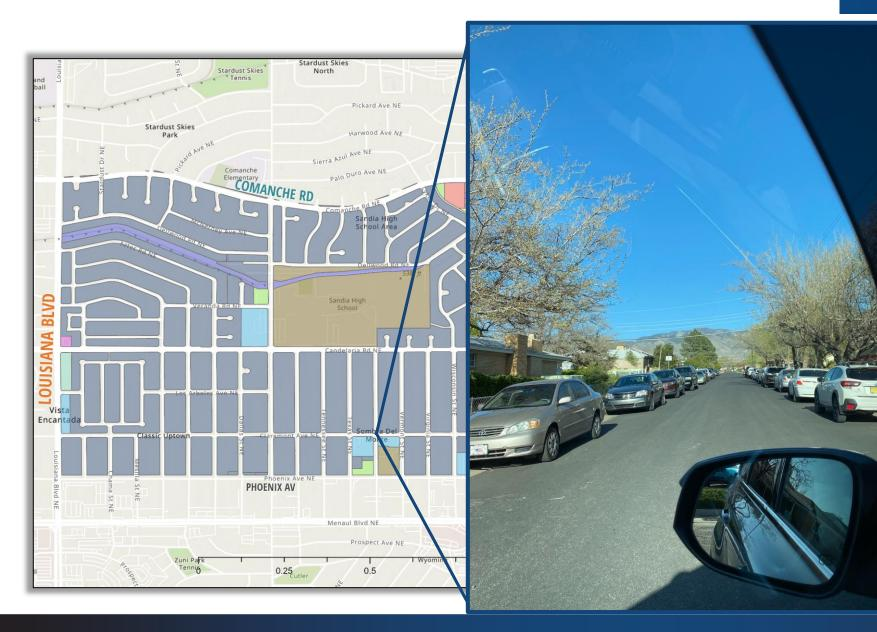
On-Street Parking





On-Street Parking





On-Street Parking

Community Provided Photo



THANK YOU

QUESTIONS?



Stephen Montaño smontano@lee-eng.com

