

# RANCHO SERENO/BUTTERFIELD **NEIGHBORHOOD TRAFFIC MANAGEMENT PROGRAM**

**COUNCIL DISTRICT 5 PROJECT** ALBUQUERQUE CITY COUNCILOR DAN LEWIS

505.338.0988







# INTRODUCTIONS

- Jonathon Kruse, PE, PTOE
  - Lee Engineering
- City Councilor Dan Lewis
  - Albuquerque City Council, District 5
- Giselle Alvarez
  - Policy Analyst, Councilor Dan Lewis, District 5
- Tim Brown, PE, PTOE
  - City of Albuquerque Traffic Engineering Division, Manager

# PRESENTATION OUTLINE

- Review of Study Area and Public Meeting #1
- Overview of Chosen Traffic Calming Concepts
- Preferred Traffic Calming Options
- Public Input

### NEIGHBORHOOD TRAFFIC MANAGEMENT PROGRAM

The goal: to address speeding and cut-through traffic on local residential streets using a set of traffic-calming tools.

#### **Key Aspects:**

- Public involvement
- Improve traffic safety
- Evaluate safety issues & recommend improvements
- Subject to CABQ's NTMP Policy Manual

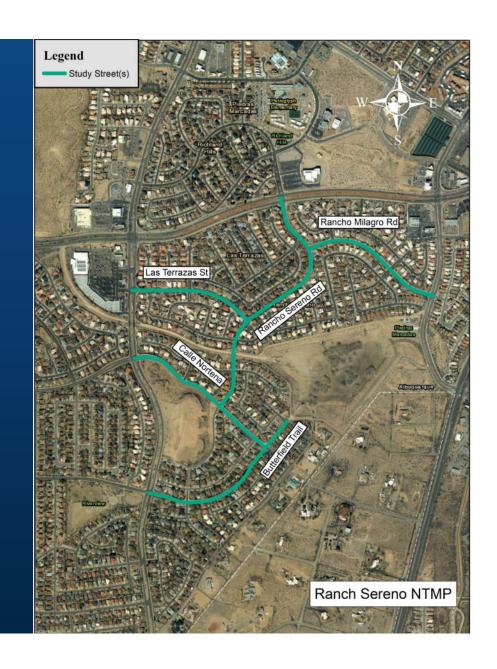


## NTMP PROCESS

#### **Steps & Procedure:**

- Residents or CABQ Staff identify potential NTMP candidate roads/neighborhoods
- 2. Data collection & evaluation
- 3. Public Input meeting #1
- 4. Evaluation and narrowing/ranking of calming alternatives
- 5. Public Input meeting #2
- 6. Recommendation for preferred alternative(s)
- 7. Consideration for implementation

# DATA COLLECTION (Study Area)



ALBUQUERQUE FIRE AND RESCUE EMERGENCY ROUTES



# TRAFFIC CALMING OPTIONS

#### Overview

- Reduced list from Public Meeting #1
- No particular order
- CABQ's NTMP Toolbox
- Public input on supported measures

### TRAFFIC CALMING OPTIONS

#### Issue and Traffic Calming Recommendation

- Speeding and Cut Through: Lane Narrowing with Median Treatment
  - Bus Stop at Rancho Milagro
- Stop Sign Compliance on Calle Nortena: Traffic Circle at Calle Nortena & Rancho Sereno
- Unmarked/Uncontrolled Pedestrian Crossing at Arroyo: Pedestrian Treatments

# LANE NARROWING WITH MEDIAN TREATMENTS

#### Description

- Reconstruct Rancho Sereno from Paseo Del Norte Blvd to Las Terrezas St
- 10.5 FT Travel Lanes
- Striping or Curb (Shown)

#### Advantages

- Provides Lane Narrowing traffic calming treatment to reduce speeds
- Reduces "cut through attractiveness" of Rancho Sereno
- Allows for additional landscaping in newly created medians

#### Disadvantages

- Expensive
- Construction Impacts
- Utility Issues/Conflicts

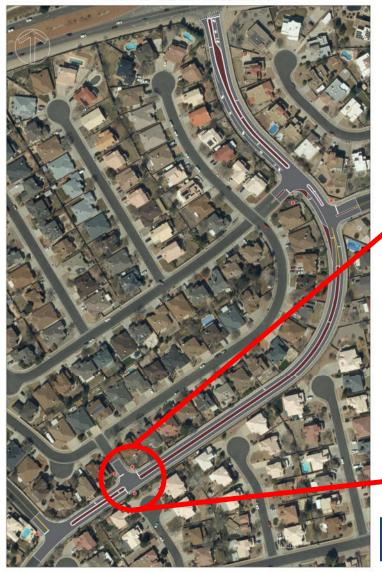








RANCHO SERENO RD CONCEPT





# MULTI-USE TRAIL CROSSING PEDESTRIAN TREATMENTS

#### Description

- Installs a marked pedestrian crosswalk on Rancho Sereno for the arroyo multi-use trail crossing.
- Reconstructs curb ramps to be ADA compliant

#### **Advantages**

- Increases driver awareness of the crossing
- Attracts pedestrians to a single crossing location
- Warns drivers of possible pedestrians in the roadway

#### Disadvantages

- May give pedestrians a falsely high sense of safety
- Installation can be costly
- May result in increased maintenance costs for pavement treatments

CROSSWALK AT RANCHO SERENO & PIEDRAS MARCADAS TRAIL



### TRAFFIC CIRCLE

#### Description

 Traffic circles are raised islands, placed in intersections, around which traffic circulates. Yield signs and stop signs can be used as traffic controls at the approaches of the traffic circle

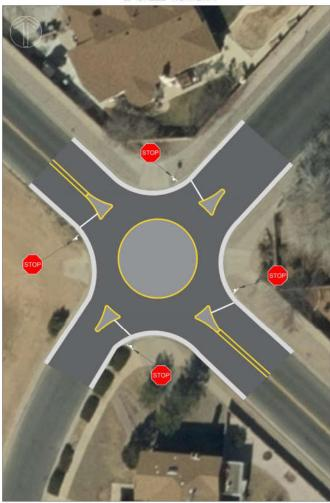
#### Advantages

- Effective at slowing travel speed
- Improves safety
- Provides increased access to main street from side street

#### Disadvantages

- Slows emergency vehicles and can be difficult for large vehicles to circumnavigate
- May require significant modifications to curb, gutter, and sidewalks

TRAFFIC CIRCLE AT RANCHO SERENO & CALLE NORTENA



# PUBLIC INPUT

# QUESTIONS?



505.338.0988





## SURVEY AND OTHER INFORMATION

- 1. Presentation slides posted to cabq.gov/traffic
- 2. Email any questions comments & concerns to:
  - 1. galvarez@cabq.gov, Giselle Alvarez, Policy Analyst
  - 2. <a href="mailto:ntmp@cabq.gov">ntmp@cabq.gov</a>, City of Albuquerque Neighborhood Traffic Management Program
- 3. Deadline for comment: March 3, 2022