

Prepared for Story of Place Institute, Littleglobe Productions, and the Resource Center for Raza Planning by Estacia Huddleston

Photo credit: Estacia Huddleston

Creative placemaking animates public and private spaces, rejuvenates structures and streetscapes, improves local business viability and public safety, and brings diverse people together to celebrate, inspire, and be inspired.

Ann Markusen

CREATIVE PLACEMAKING

Ann Markusen, Markusen Economic Research Services Anne Gadwa Nicodemus, Metris Arts Consulting From <u>Creative Placemaking</u>

- See more at: http://arts.gov/grants-organizations/our-town#sthash.Ut6fqCnl.dpuf



Public Art is a catalyst in some way in all examples in this palette.

"Creativity is a great motivator because it makes people interested in what they are doing. Creativity gives hope that there can be a worthwhile idea. Creativity gives the possibility of some sort of achievement to everyone. Creativity makes life more fun and more interesting." Edward de Bono

Artists have a unique role in transforming space.

CREATIVITY DRIVES TRANSFORMATION

Art driven placemaking can be transformative.

Placemaking Initiatives in the International District

- Creation Park in the La Mesa Neighborhood
- International District Trail Project
- Healing Garden at the American Indian Center
- Eagle Nest Garden at the Kirtland Elementary
- Private Mural by Fernando Corona (video- 1:44)
- Albuquerque Public Art

Placemaking has been going on in the international district for some time. These projects are highlight that effort. It is important to acknowledge the work that has been done, so that we can build on community promises and success.

Mural video





Photo sourced from: Moises Gonzales



TV spot on ID Trail: Video 2:07

ACHIEVE spot on ID Trail: video 4:21 http://www.youtube.com/watch?v=BIHVqfTri_E



Video 2:07



Video 2:07

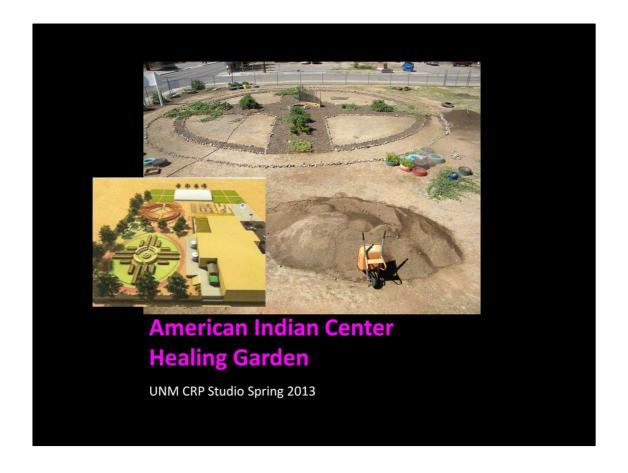
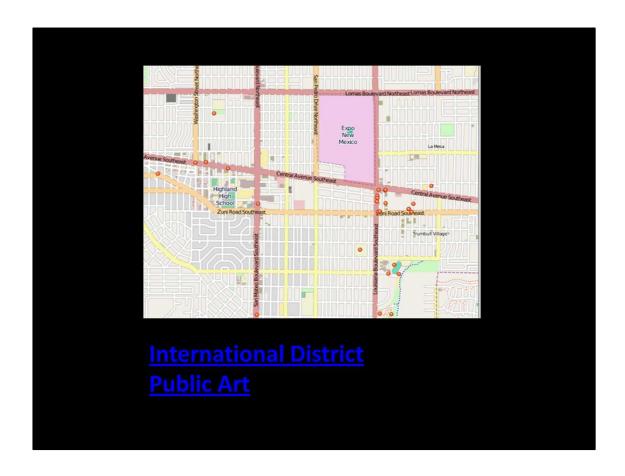



Photo sourced from:

 $https://www.facebook.com/ResourceCenterForRazaPlanning/photos_stream$

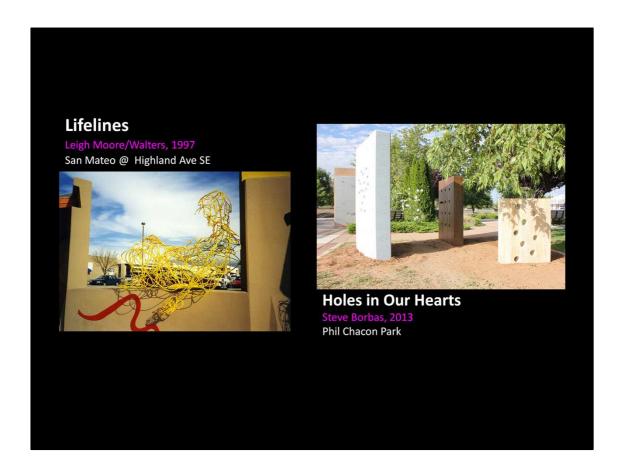
UNM Students design and build the garden in 2012.



Building on existing assets: International District Public Art Interactive map details area public art. Orange dots refer to public art on the Albuquerque Public Art Interactive map. Screen shot from: http://www.cabq.gov/culturalservices/public-art/public-art-in-albuquerque/interactive-public-art-map/



Some examples of public art in the International District

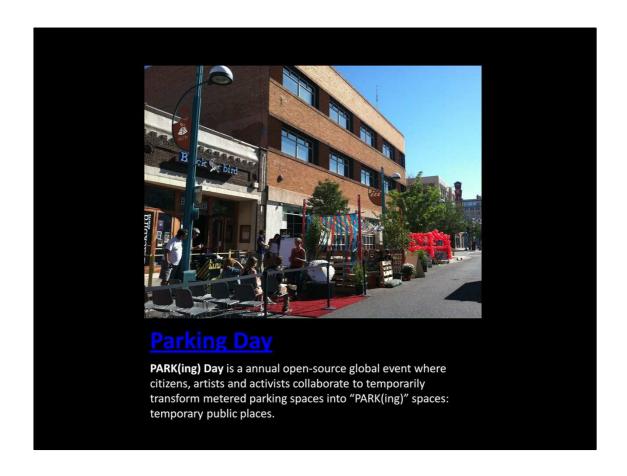


Photos sourced from: http://www.flickr.com/photos/abqpublicart/



Tactical Urbanism and other place based urban prototypes, happen in the boundaries between citizen engagement, planning and Art





Started in San Francisco by Art/planning collaborative ReBar.

Parking Day ABQ 2013

Photo credit: Estacia Huddleston



Photo sourced from: http://remikeable.com/remike-is/



Evolving concepts include sit-stations along routes. Photo sourced from Walk Santa Fe Facebook page

CREATIVE PLACEMAKING

- Pop-Ups
- Paint
- Up-cycle
- Electronic Applications
- Community Mapping & Navigation
- Community Platforms



Austin Food Trucks 2012 Photo credit Estacia Huddleston

Placemaking with Pop-ups

- Building Better Blocks
- Pavement to Plazas
- Streets For People



Idea is prototyping urban interventions. Artists often lead this process.

Powell St Promanade- A Pedestrian Sidewalk extension in San Francisco, photo credit:
Estacia Huddleston



Lighter, Quicker, Cheaper- Short term action for long term change. Not designed to be a solution, but a response to lack of place. (Mike Lydon) Testing prototypes Photo sourced from http://betterblock.org/

More Pop-ups

- Parking Day, pedestrian promenades and Parklets
- Little Libraries



Little Libraries suppor neighborlyness and literacy. Small Scale intervention.

Pop- Ups can happen at any scale...

Photo sourced from: http://littlefreelibrary.org/gallery-of-little-free-libraries/

More examples:

http://www.treehugger.com/urban-design/made-in-lower-eastside-miLES-storefront-transformer-pop-up-new-york-city.html


http://www.interboropartners.net/2013/rest-stop/

Placemaking with Paint

- Transformative paint at scale
- Lighter, quicker, cheaper



Tudo de cor para você, Santa Marta, Rio de Janeiro (photo source: <u>favelapainting.com</u>) Haas & Hahn



http://www.phillypainting.org/

"This project is initiated by the City of Philadelphia Mural Arts Program, who employed Dutch artists Haas & Hahn through a residency program to realize a series of giant art interventions in different locations in the city, together with members of a community in North Philadelphia."

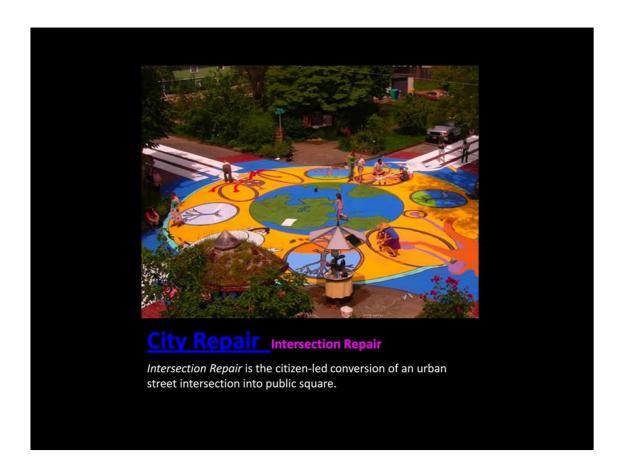


Photo sourced from Cityrepair.org



Creating a Vision of place. Photo sourced from Monacaron.com

Upcycled Placemaking

- Park Mobiles
- Shipping Container Gardens
- Transformative Architecture



Upcycling re-purposes material into new, better things. One of the things these strategies have in common is the creative re-use of resources in the community.

Garth Britzman

Photos sourced from: http://www.behance.net/gallery/%28POP%29culture/3874285



CMG Landscape architects

 $Photo \ sourced \ from \ http://www.mission.org/2011/09/07/soma-parkmobiles-profiled-by-the-la-times/$





Photo sourced from: http://www.spiegel.de/fotostrecke/photo-gallery-zurich-s-hipster-heaven-fotostrecke-100085-5.html



Abandoned house transformed into 100 person public space and performance space.

Placemaking with Water


- Noel Harding- Elevated Wetlands
- Michael Bernstein- Ten Yards
- MARS Architects- The Water Bench
- Depave
- Stacey Levy



Photo sourced from: http://www.land-lab.com/elevated_wetlands.html



Photo sourced from https://picasaweb.google.com/DepavePDX/DepavePortlandCommunityCollege#589306 8726488314098



http://stacylevy.com/installations/dendritic_decay_garden.php

Electronic Applications for Placemaking

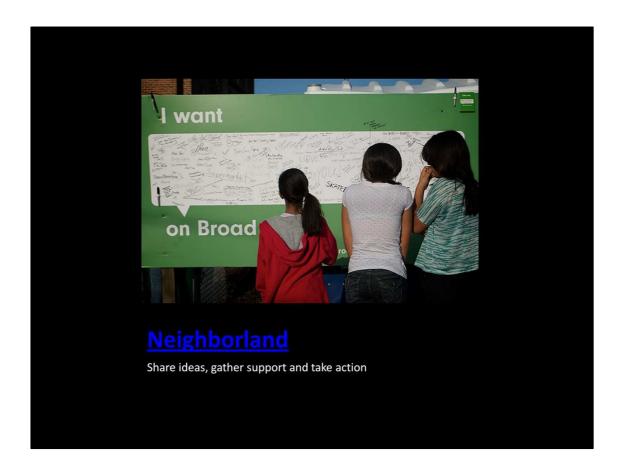
- Digital platforms for idea sharing/doing
- Open-source planning
- Crowdfunding implementation





"Candy Chang is an artist who reimagines public spaces for introspection." Low tech interventions to high tech connection.

[&]quot;Making cities more emotional"



Grew from Chang's work...Lo tech and high tech solutions.

"What is Neighborland?

Neighborland is a new way for residents to collaborate with local organizations to take action on important issues. It's free for residents to share their ideas and insights with organizations. Join the more than 350,000 people and 100 organizations working to make their cities and neighborhoods in the U.S. better"



"ioby is a crowd-resourcing platform for people who want to make positive change in their own neighborhoods." http://ioby.org/

Photo sourced from:https://ioby.org/project/hampline

More on Chicago's Infrastucture Trust: http://chi.streetsblog.org/2013/04/17/the-chicago-infrastructure-trust-as-a-way-to-fund-big-public-projects/

More platforms: http://www.urenio.org/2012/09/04/fiv-platforms-for-crowdfunding-civic-projects/

Placemaking with Mapping & Community Navigation

- Hyper-mapping
- Wayfinding
- Community created tours



This kind of placemaking can be done low tech and high tech, often the intitution provides the high tech access.

Community Wayfinding in Tucson neighborhood utilized local artists to create navigation point in underutilized roundabout.

Photo credit: Estacia Huddleston

- Mobile Hi Fi: "historical excavation through time travel, experienced through the
 perspectives of immigrants from different time periods. Using GPS-enabled Nokia tablets,
 users can access audio, photos and maps that comprise these Immigrant's Guides while
 walking around the neighborhood."
- Ghost Metropolis 21st Century Atlas: "is a global history of Los Angeles since
 earliest human habitation, written in narrative, non-academic prose, presented in print form
 as a hybrid of textual, cartographic, and photographic representation, in print, online
 (HyperCities), and public art formats. "



Hypercities

A collaborative research and educational platform for traveling back in time to explore the historical layers of city spaces in an interactive, hypermedia environment.


http://hypercities.com/ "HyperCities is a collaborative research and educational platform for traveling back in time to explore the historical layers of city spaces in an interactive, hypermedia environment."

Photo sourced from: http://hypercities.com/pdub/pdub-past/



Wayfinding is an emerging and often citizen led city intervention that adds to place. Wayfinding can take many forms. Citizens, cities and municipalities can customize their own wayfinding system with online tools. Signs are printed and shipped to your door. http://walkyourcity.org/. Walk Raleigh orgin

Creative Santa Fe



"Artist Nina Honiball spent the first few months of 2009 working with the community in Bromley by Bow, in a project that aimed to encourage and enable people to work together to make a visible difference in their environment.

<u>Makeshift</u> is the result of this project - connecting ideas about public art and interventions, participation and community building, and narrative theory. By providing a new way for local people to meet, interact, and think about their environment, Makeshift offers a novel approach to involving the community in decisions that will affect their neighbourhood." http://www.bbbc.org.uk/news.php/189/makeshift-project

"The idea that flows from the human spirit is absolutely unlimited. All you have to do is tap into that well. I don't like to use the word efficiency. It's **creativity**.

It's a belief that every person counts." Jack Welch



Email Michael Pride- NEA Cite Our Town-funding support provided by...

